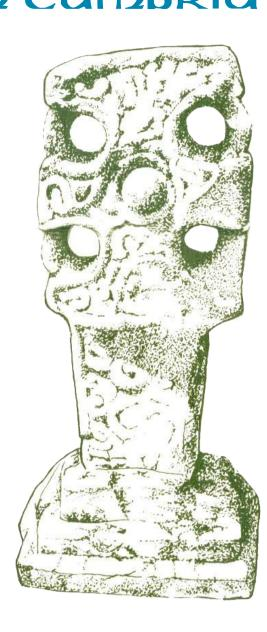
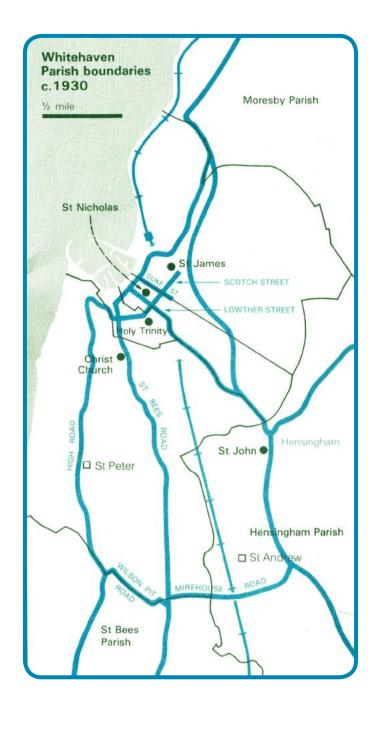
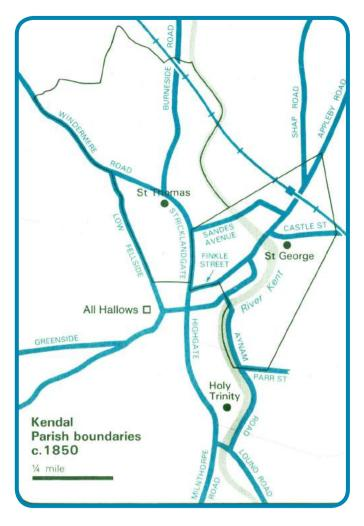
charch of england parishes in Cambria





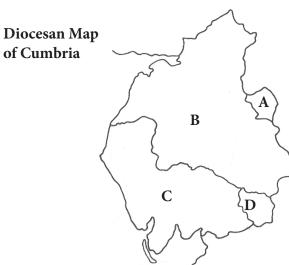


Key for all town maps

● Parish Church — Parish Boundary

☐ Parish Church (boundaries of parish unknown)

The additional detail is a guide to the area covered by each Parish. It does not always represent the actual historical content at the date goven for each map



Since the creation of the Diocese of Chester in 1541, the area of Cumbria comprised:

Area A: part of the Diocese of Durham; Area B: the Diocese of Carlisle (except the Parish of Nether Denton which was transferred from the Diocese of Durham to the Diocese of Carlisle in 1703); and Areas C and D: part of the Diocese of Chester.

The following changes occured up to 1920: 1836: D becomes part of the newly-formed Diocese of

1856: The Diocese of Carlisle (B) is enlarged by the addition of C.

1882: A is transferred to the newly-formed Diocese of Newcastle.

1920: D is transferred to the newly-formed Diocese of Bradford.



Published by Cumbria County Council Copyright © Cumbria Archive Service 2014

